

•File with the FAA at least 30 days in advance (for cranes).

Why File?

- It's the law!
- Ensures a safe operation.
- Liability

N/TE:

FAA and MDAD

- Work together to ensure aviation safety.
- FAA can identify obstructions and protect airspace. MDAD enforces FAA regulations.
- MDAD will not approve crane use if FAA requirements have not been met.
- MDAD can help you to determine if you need to file with the FAA.

CFR Title 14 Part 77 Surfaces

• What is it?

- Code of Federal Regulation (CFR) Title 14 Part 77
- "CFR Title 14 Part 77 establishes standards and notification requirements for objects affecting navigable airspace."
- Title 14 Part 77 prescribes certain imaginary surfaces projected to help determine whether obstructions pose any danger to aircraft in the vicinity of the airport.

Part 77 Basics

What does it do?

- Evaluates the effect of the proposed structure or alteration on aircraft operating procedures.
- Determines the potential hazardous effect of the proposed structure or alteration on air navigation.
- Identifies mitigating measures to enhance safe air navigation
- Charts new man-made objects.

Part 77 allows the FAA to identify potential aeronautical hazards in advance thus preventing or minimizing the adverse impacts to the safe and efficient use of navigable airspace.

"The notice required under section 77.13 (a) (1) through (4) must be submitted at least 30 days before the proposed construction is to begin."

FAR Part 77 Failure to Comply

Persons failing to comply with the provisions of FAR Part 77 are subject to Civil Penalty under Section 902 of the Federal Aviation Act of 1958, as amended and pursuant to 49 U.S.C. Section 46301(a).

MHA

Part 77 Notification Requirements (When do I need to file with the FAA?)

- Part 77 Notice Criteria
 - Any proposed construction or alteration more than 200 ft. above ground level (AGL) at its site.
 - Within 20,000 ft. of a public-use or military airport having at least one runway more than 3200 ft. in length and exceeding a **100:1 slope**.
 - Within 10,000 ft. of a public-use or military airport having no runway more than 3200 ft. in length and exceeding a 50:1 slope.
 - Within 5,000 ft. of any public-use heliport and exceeding a 25:1 slope.

Anything which exceeds the above is automatically considered an obstruction by the FAA, although it might not be considered a hazard, until the FAA determines so.

Anytime the FAA or MDAD deems it necessary.

How do I notify the FAA?

- "e-file" online at https://oeaaa.faa.gov
- Mail any additional background information to the FAA Express Processing Center at:
- Federal Aviation Administration Air Traffic Airspace Branch - ASW-520 2601 Meacham Blvd Ft. Worth, TX 76137-0520
- Any information forwarded to this office will be electronically uploaded to your case.

• Any information larger than 8.5" x 11" must be mailed to the above address. The FAA will forward it to the appropriate personnel.



You'll need Latitude and Longitude in NAD83 to complete the application process.

• Some sites available where one may obtain Lat/Long information, such as :

- Google Earth
- Topozone
- Maporama
- Maptech
- Terraserver
- Others

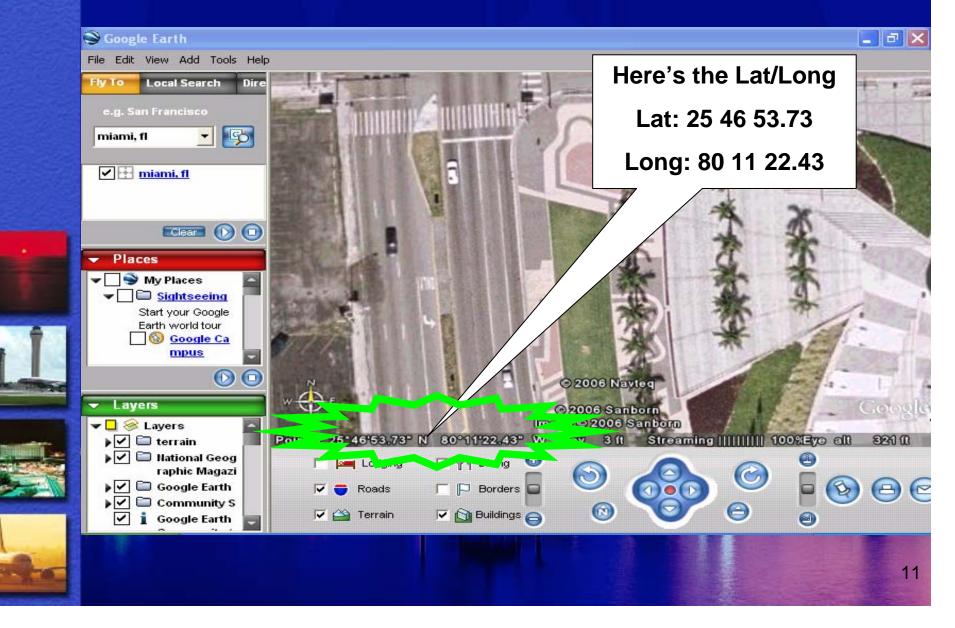
•Disclaimer:

•These sites are neither endorsed nor promoted by the FAA or MDAD. These sites were provided for informational purposes only.





Example of how to find Lat/Longs on "Google Earth"



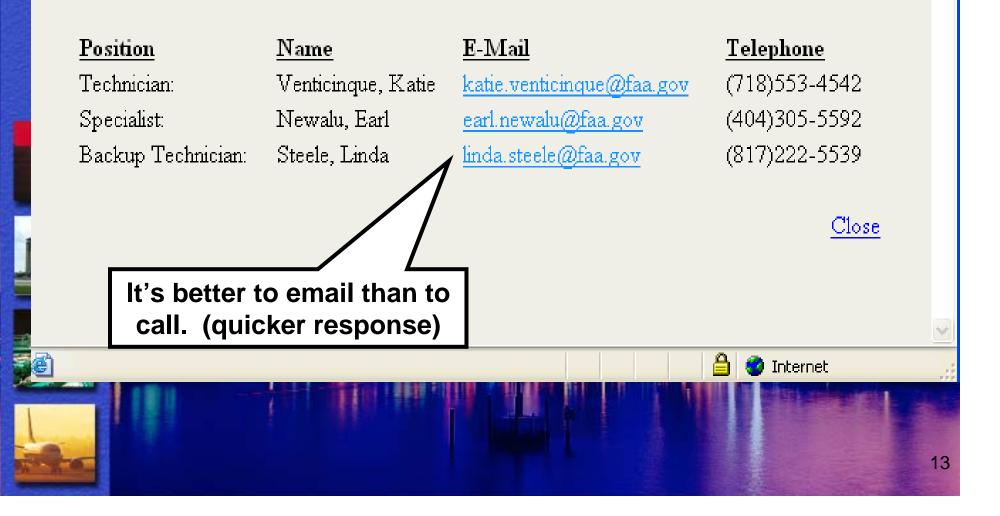
Advantages of E-filing

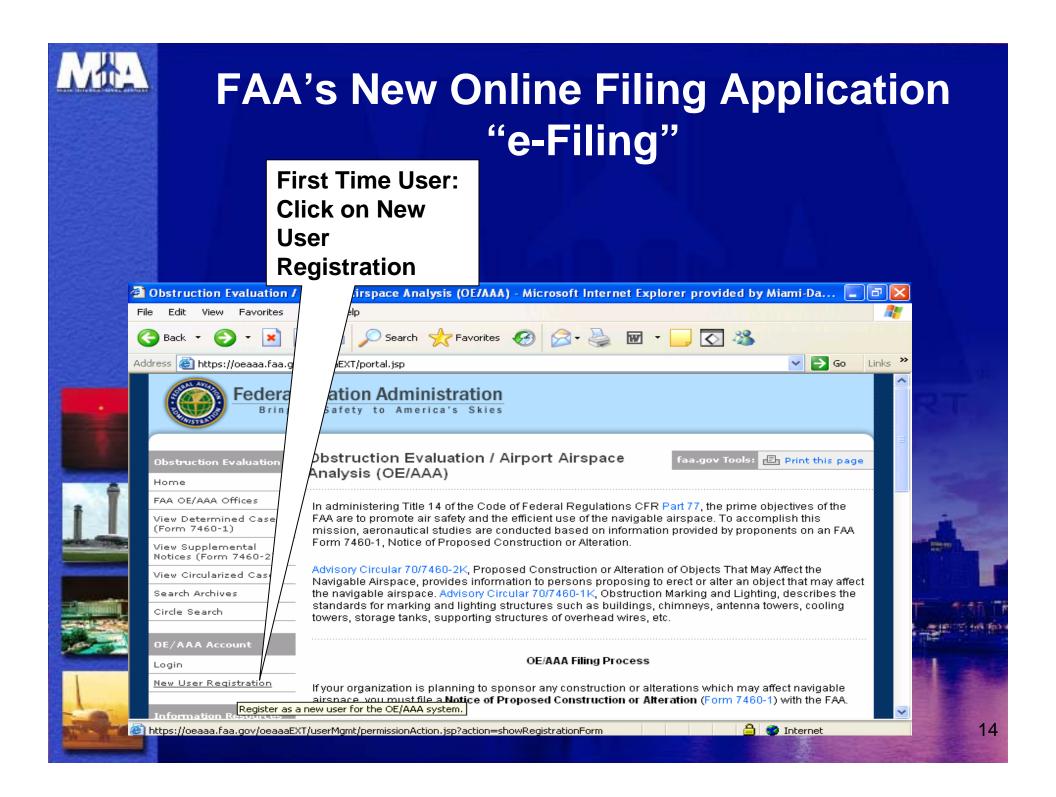
- Allows for quicker response time.
- No potential mail delays.
- You instantly receive an aeronautical study number. This number should be referenced on any inquiries and all correspondence referencing your project.
- You can monitor status of your filing on a real-time basis by logging onto your registered account at : <u>https://oeaaa.faa.gov</u>
- Eliminates your need to call FAA personnel for status updates, allowing them to work on your case!
- The website is available for your convenience 24/7.

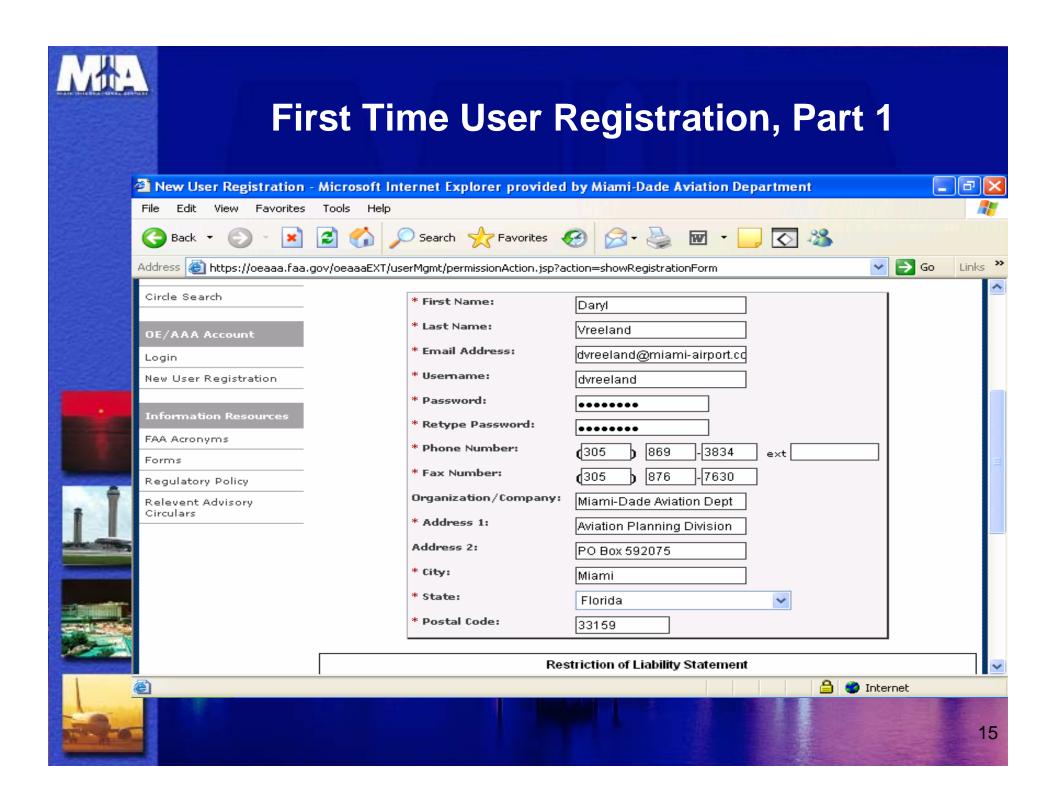
Areas of Responsibility All emails should be sent to the Technician AND the Specialist

🕙 https://oeaaa.faa.gov - Air Traffic State Contacts - Microsoft Internet Explorer provided ... 📒

Florida - Southern

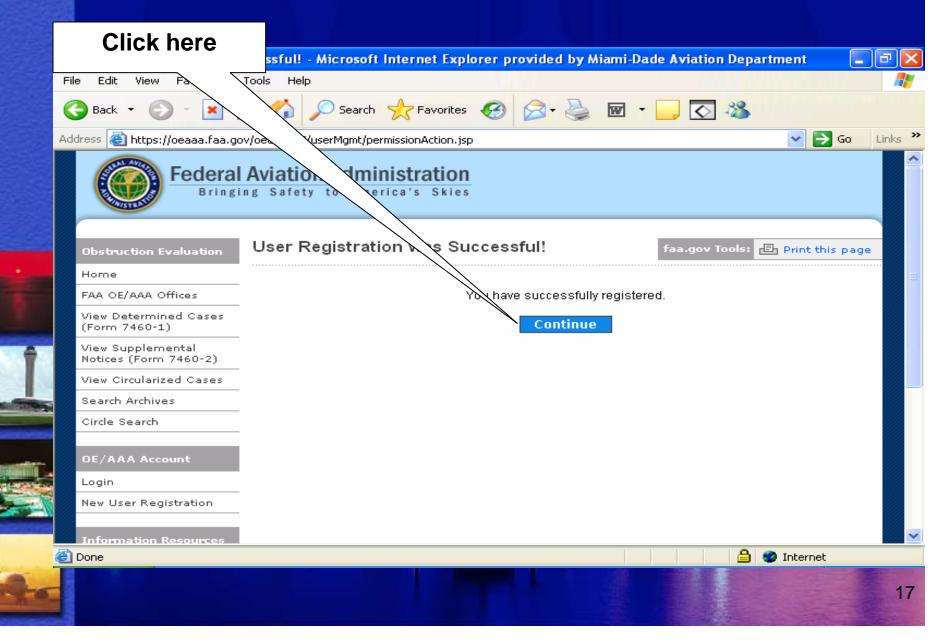






			, Part 2
New User Registration - Microso	ft Internet Explorer provide	ed by Miami-Dade Aviation Department	
	Help		
🌀 Back 🝷 🜍 🕤 💌 💋 🏠	Search 👷 Favorites	🚱 🎯 · 🌺 🖬 · 📙 🐼 🍪	
Address 🚳 https://oeaaa.faa.gov/oeaaaE	XT/userMgmt/permissionAction.jsp	?action=showRegistrationForm	💌 🄁 Go Lir
Relevent Advisory Circulars	Organization/Company	Miami-Dade Aviation Dept	
	* Address 1:	Aviation Planning Division	
	Address 2:	PO Box 592075	
Check the box	* City:	Miami	
	* State: * Postal Code:	Florida 💌	
		33128	
	R	estriction of Liability Statement	
		or guarantees about the accuracy, verification of of the contents of this website and expressly dis	
erro- statutory		of this website. No warranty of any kind, implied, arranties of non-infringement of third party rights	
Click on the 📴	or its hypering to other Intern	edom from computer virus, is given with respect et resources. Reference in this website to any s	pecific commercial
CIS		e use of any trade, firm or corporation name is fo ot constitute endorsement, recommendation, or	
		I accept the above statement.	
Ê		Submit Cancel	

You're Finished Registering!



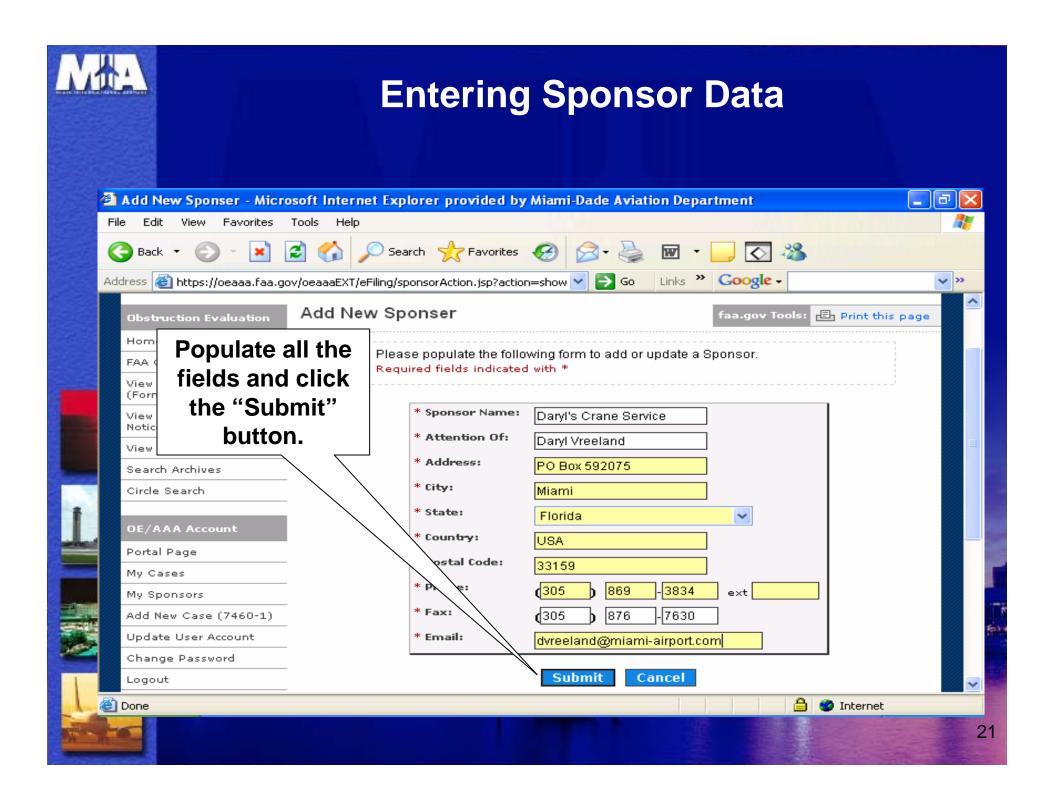


We receive a Confirmation email

🔀 Thank you for your registration with OE/AAA Message (Plain Text)					
Eile Edit View Insert Format Tools Actions Help Type a question for h	elp 👻				
🛛 🖗 Reply to All 🕼 Forward 🥔 🗈 👻 🎦 🗙 🔺 🔹 👻 🖉 🗸					
From: oeaaa_helpdesk@cghtech.com Sent: Thu 2/2/2006 2:11 PM					
To: Daryl Vreeland Cc:					
Subject: Thank you for your registration with OE/AAA.					
Daryl Vreeland,	^				
Your registration has been confirmed for the OE/AAA web application at <u>http://oeaaa.faa.gov</u> .					
We registered your account with the following information:					
Username: dvreeland					
Email: dvreeland@miami-airport.com Phone: 305-869-3834					
Fax: 305-876-7630	=				
For security reasons, your password is not included in this email. If you forget your password, you may reset it by navigating to the "Forgot my Password" link on the OE/AAA logi:	n				
page.					
Thank you for your registration to use the OE/AAA web application.					
OE/AAA Support Desk					
Phone: 202-741-2150 Email: oeaaa helpdesk@cghtech.com					
	~				
	1				

OE/AAA Portal F	add a case for a pothetical ew crane	Page -Dade Aviation Department Links **
Obstruction Evaluation	OE/AAA Portal Page	faa.gov Tools: 🕒 Print this page
Home	Account Details	E/AAA Cases & Sponsors
View Determined Cases (Form 7460-1) View Supplemental Notices (Form 7460-2) View Circularized Cases Search Archives Circle Search OE/AAA Account Portal Page My Cases My Sponsors	Name:Daryl VreelandUser Name:dvreelandLogin Time:02/02/2006 02:10:44 PMIP Address:123.456.78.912Actions:Opdate Account InformationChange PasswordLogout	My Cases Add New Case My Sponsors Add New Sponsor Air Traffic Areas of Responsibility NEW My Cases by Status: Draft 0 Accepted 0 Add Letter 0 Work in Progress 0 Determined 0 Circularized 0 Terminated 0 All 0
Add New Case (7460-1) Update User Account Change Password Logout Information Resources	Email Notifications Circularized Case Notification	Help & Documents OE/AAA Support Desk Phone: 202-741-2150 Email: oeaaa_helpdesk@cghtech.com • OE/AAA System User Guide • FAA Acronyms

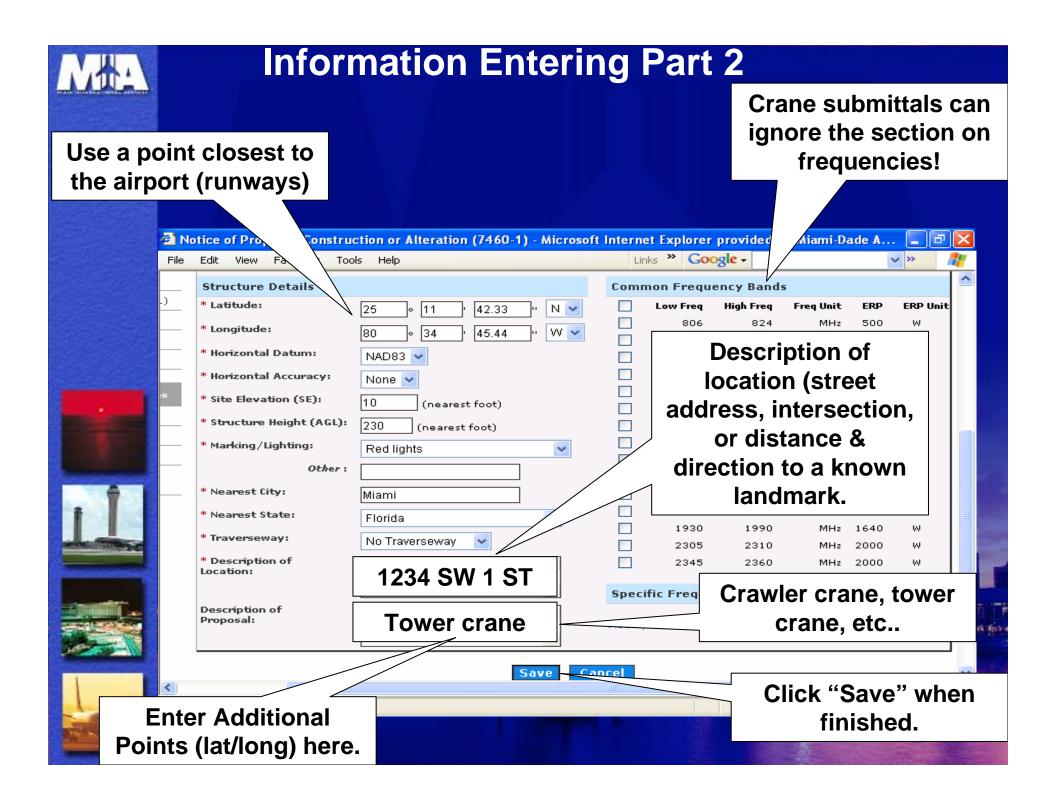
M			nsor first (only ne first time you file)	eds to		
	🚰 Sponsor Required - Micr	osoft Internet Explorer provided by M	iami-Dade Aviation Department	_ @ 🛛		
	File Edit View Favorites	Tools Help		A		
	🌀 Back 🔹 🕥 🔹 💌	😰 🏠 🔎 Search 🤺 Favorites 🍕	3 🗟 • 🌺 📼 • 🧾 🐼 🦓			
	Address 🕘 https://oeaaa.faa.g	ov/oeaaaEXT/eFiling/locationAction.jsp?action=sl	howl 💙 🛃 Go 🛛 Links 🎽 Google 🗸	v »		
	Bring	Aviation Administration	faa.gov Tools: 🕞 Print	t this page		
	Obstruction Evaluation	oponeon required	188.90* 1005. E Phil	=		
	FAA OE/AAA Offices	You must add a Sponsor before creating a new Case (7460-1).				
	View Determined Cases (Form 7460-1)		Add New Sponsor			
	View Supplemental Notices (Form 7460-2)					
I	View Circularized Cases					
June 1	Search Archives	We need to add a s	ponsor first! (where the FAA	will send		
	Circle Search	any written corres	spondence or contact you by	phone)		
	DE/AAA Account		ner/operator of the structure			
	Portal Page		· · · · · · · · · · · · · · · · · · ·	beilig		
-	My Cases		studied)			
	My Sponsors		that now by alighting have			
1		Let S do	that now by clicking here.			
				20		

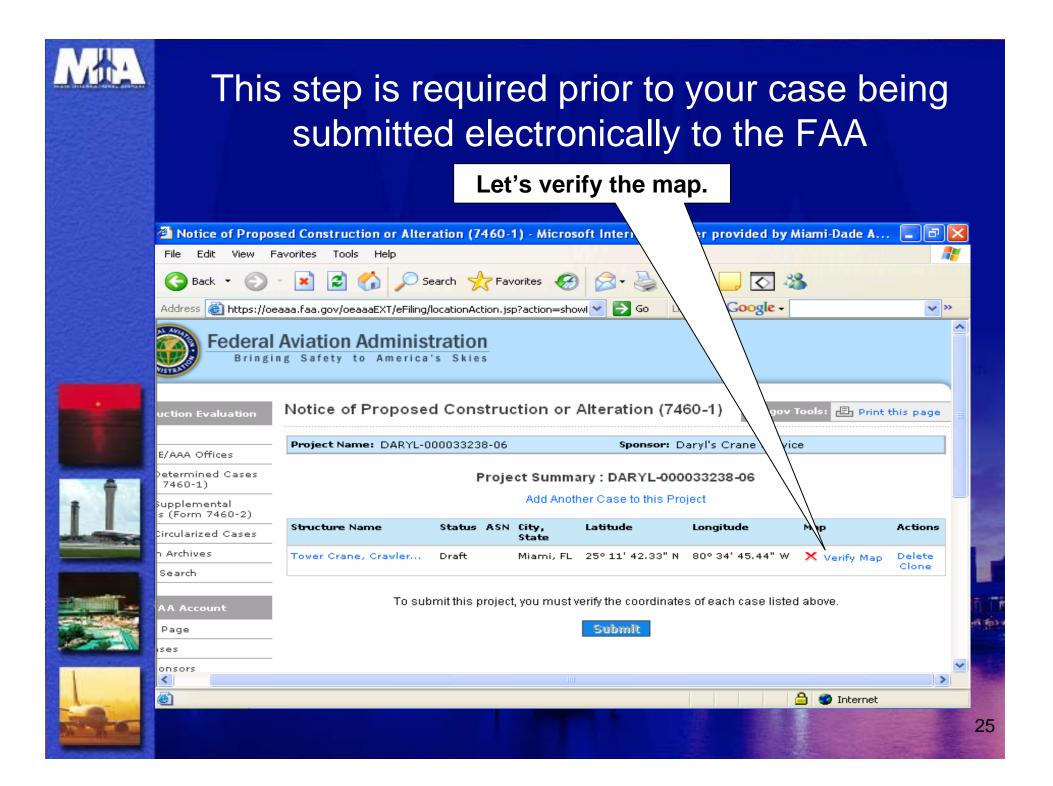


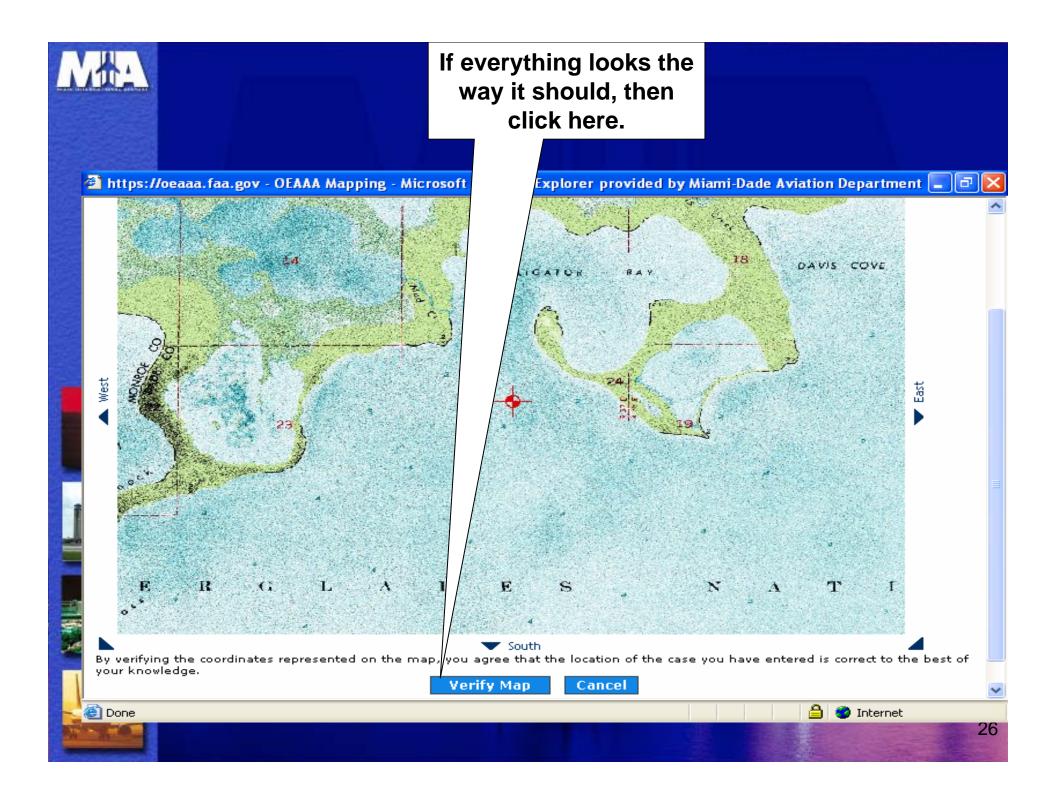
		a	dded.			
🚳 🚰 My Sponsors - Microsof	t Internet Explorer pro	ovided by Miami	-Dade Aviation [Department		_ 7
File Edit View Favorites	Tools H <mark>elp</mark>			· /4)		4
G Back 🝷 🕤 💌 💌	😰 🏠 🔎 Search	Ravorites	🛛 🖉 - 🍃	w · 🗾 🐼	-25	
Address 🕘 https://oeaaa.faa.	gov/oeaaaEXT/eFiling/spons	orAction.jsp?action=	=show 🔽 🄁 Go	Links * Google	-	* 3
	I Aviation Admin					
Obstruction Evaluation	My Sponsors			faa.gov	Tools: 🕒 Print	this page
Home	Add New Sponsor					
FAA OE/AAA Offices	 L* Add Mew Sponsor 					
View Determined Cases (Form 7460-1)	Records 1 to 1 of 1					Page 1 of 1
View Supplemental Notices (Form 7460-2)	Sponsor Name	Attention Of	Phone	Email	City	State
View Circularized Cases	Daryl's Crane Service	Daryl Vreeland	305-869-3834	_	rport.com Miar	mi FL
Search Archives	Deserves 4 to 4 of 4		Rows per Pag		*	Dama 4 af 4
Circle Search	Records 1 to 1 of 1		Page:	1	ŀ	Page 1 of 1
OE/AAA Account]	Now we	e can add		
Portal Page						
My Cases	-			v case.		
				k here)		

Populate the Information (This is for a typical crane scenario)

	ow will you ide e crane (invoid	ce #,		Favorite	~	Ø- ₹	io Links [×]		Crane sub section		s can ig equend		the
со	project #, etc How does you mpany identify specific crane	, ur / this		or Alterat					ov Tools: 🖪	3 Print	thi		
	Construction / Altera	tion Info	rmation			Struc	ture	ary					
	* Notice Of:	Construc	construction 🗸				* Structure Name: Project # 111AAA						
s	* Duration:	Tempora	emporary 🗸				* Structure Type: Crane			~			
	if Temporary :					Other :							
	Work Schedule - Start:	01/01/200		 m/dd/yyyy)		FCC Number:							
	Work Schedule - End:	01/04/200		m/dd/yyyy)		Prior /	SN:	~	-] - [\dashv	E	-
	State Filing:		~										
	Structure Details					Common Frequency Bands						15.07	
	* Latitude:	25	o 11 '	42.33 "	N 🛩		Low Freq	High Freq	Freq Unit	ERP	ERP Un	iit	line fijnere
	* Longitude:	80	° 34 '	45.44 "	W 🗸		806 824	824 849	MHz MHz	500 500	W W	~	
<						1111						>	
🕘 Dor	ne								🔒 🥑 Ir	nternet			
and the second	2.6												23

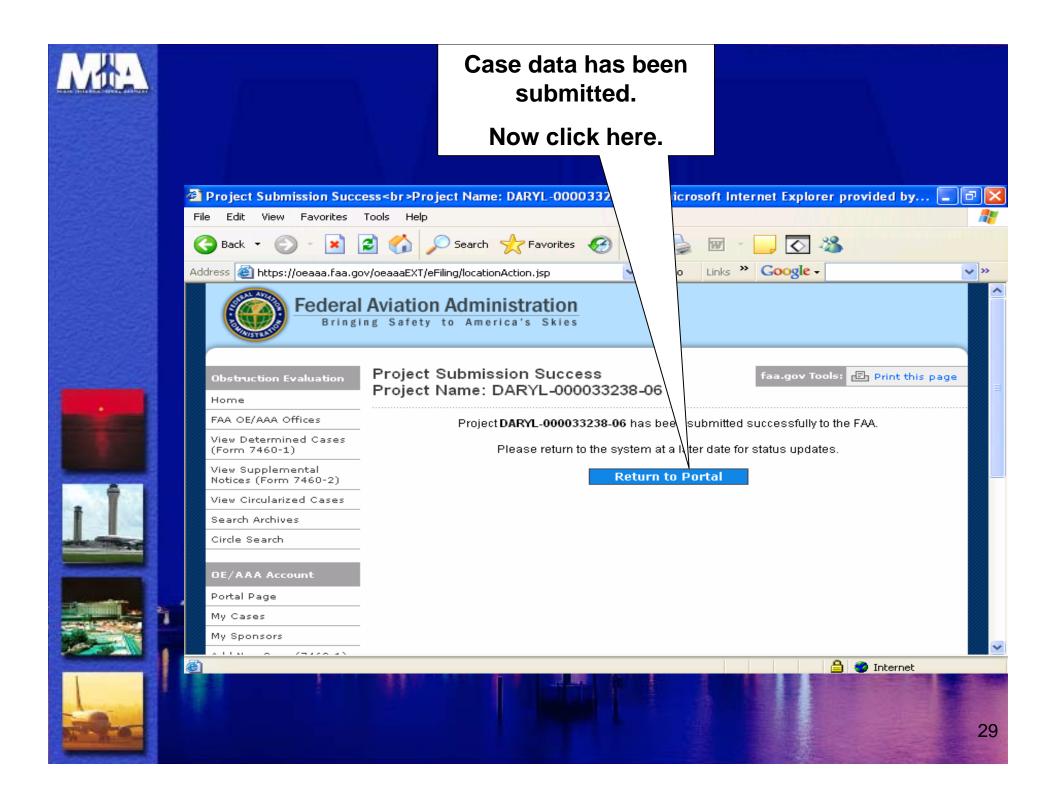






					h.me	1 L		
		Y	ou can	now s ase dat		τ		
Notice of Propo	sed Construction or Alte	eration (746	0-1) - Micro	soft Int	lo	rer provided by	/ Miami-Dade A	_ P
	avorites Tools <mark>Help</mark>							
🌀 Back 🔹 🕤	- 🗷 🖻 🏠 🔎	Search 🥂 I	Favorites 🥳	9 🔗	W	- 📃 💽	28	
Address 🕘 https://oe	aaa.faa.gov/oeaaaEXT/eFilin	g/locationAction	1.jsp?action=sh	iowl 🔽 📘	Link	s » Google -		v »
	Aviation Adminis							
iction Evaluation	Notice of Propose	ed Constr	uction or	Alterat	(746	0-1) faa.go	v Tools: 🕒 Print	this page
E/AAA Offices	Project Name: DARYL-	000033238-0	6	Sp	er: Da	ryl's Crane Serv	vice	
etermined Cases 7460-1)		Pro	oject Summ	-	1	33238-06		
upplemental \$ (Form 7460-2)			Add Ano	ther Case 1	iis Proje	ect		
ircularized Cases	Structure Name	Status AS	SN City, State	Latitude		Longitude	Мар	Actions
Archives Search	Tower Crane, Crawler	Draft	Miami, FL	25° 11' 4	33"N :	80° 34' 45.44" W	/ 🝼 Show Map 🎯 (Re-Verify)	Delete Clone
A Account			You may s	ubmit your c	se to the	FAA.	-	
Page				Submit				
ses				Submit				
onsors								
E Done							🔒 🥥 Internet	>
E Done							🖃 🥪 Internet	

MA		Click on "I Confirm"
	Confirm Project Submiss	sion sio
	File Edit View Favorites	Tools Help
	🕒 Back 🔹 🌍 🕤 💌	😰 🏠 🔎 Search 🧙 Favorites 🧭 🖉
	Address 🕘 https://oeaaa.faa.go	ov/oeaaaEXT/eFiling/locationAction.jsp
	Bringi	I Aviation Administration ing Safety to America's Skies Confirm Project Submission faa.gov Tools: Print this page
	Obstruction Evaluation	Project Name: DARYL-000033238-06
	Home FAA OE/AAA Offices	
4	View Determined Cases (Form 7460-1)	Please confirm you would like to submit Project DAR L-000033238-06 and associated cases to the FAA for processing.
	View Supplemental Notices (Form 7460-2)	I Confirm Back
and the second	View Circularized Cases	
	Search Archives	
	Circle Search	
	OE/AAA Account	
	Portal Page	
	My Cases	
	My Sponsors	
	Done	🔒 🔮 Internet
Since -		28



	Click here to add an attachment.	
Fil	My Cases in ACCEPTED Status - Microsoft In ile Edit View Favorites Tools Help Back • O - E C C C C C C C C C C C C C C C C C C	Study Number (ASN)
Fe	iddress in ACCE Action.jsp?action=show. Image: Content of the show in the sh	faa.gov Tools: E Print this page
anta 746	Cases Show All Cases (1) Draft (0) Accepted (1) Work in P ess (0) Determined (0) Circularized (0) minated (
	DARYL-000033238-06 Tower Crane, Crawler 2006-ASO-642-OE Accepte Rows per Page: 20 Records 1 to 1 of 1 Page: 1	ed 02/02/2006 Miami FL Page 1 of 1
		Internet

To submit additional info: Ð 🚰 Notice of Proposed Construction or Alteration (7460-1) - Microsoft Internet Explorer provided by Miami-Dade A... File Edit View Favorites Tools Help 2 Search 📌 Favorites 🧭 Back 🔻 × W -Links » Google -Address 🙆 https://oeaaa.faa.gov/oeaaaEXT/eFiling/locationAction.jsp?action=showl 💙 🄁 😡 ¥ >> Click here to create a Administration o America's Skies fax cover sheet if you want to fax over Proposed Constr Print this page information about me: DARYL-000033238-0 ne Service your case. 033238 ame Status ASN City, Latitude Longitude Map Actions Letter State 2006-ASO-642-OE Miami, FL 25° 11' 42.33" N e, Crawler.... Accepted 80° 34' 45,44" W 🍼 Show Map Create Fax Cover None Upload a PDF Click here to upload a PDF. > 🔒 🥝 Internet ð 31

	Upload a PDF
	省 https://oeaaa.faa.gov - Upload PDF File for Case: 2006-ASO-642-0E - Microsoft Internet Explorer provided by M 🔳 🗗 🔀
	Upload PDF File for Case: 2006-ASO-642-OE
	 Choose a document type Click Browse to select an Adobe PDF file from your PC Click Submit to attach the file to your case
	Choose Type of Document: 7460-1 Case File to upload: Browse
	Only PDF files may be uploaded to the system Submit Close
÷ 1	
	E Done
	Done Internet

dat in	ta to the FA to your cas	his coversheet to fail A and it will be quic se data by use of the Filing/faxCoverSheetViewer, jsp?docTypeID=1@submit=S	kly entered bar code.
Comments Attachments		Image: A constraint of the permenent record. Part of the designated areas. Part questions call 202. All of the designated areas. Part quest	
		1 of 1 🕨 🕅 😋 💿	
Done			B S Unknown Zone



FAA Determination Work Stages

• Draft

The FAA has not yet received case data.
 Applicant needs to complete map verification.

Accepted

Applicant has completed e-filing requirements.
 Case is pending FAA review and verification.

• Add

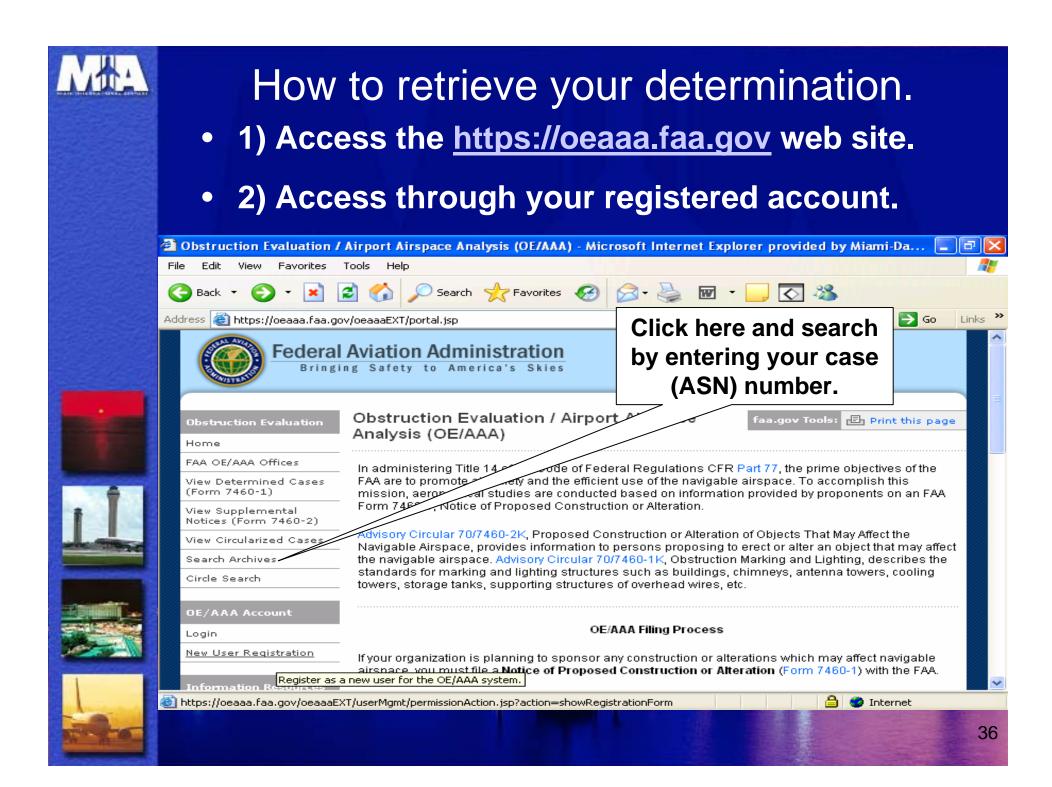
 Additional information (could be site elevation, additional lat/longs, etc) is required from the applicant. Applicant is allowed 30 days to respond or case will be terminated.

FAA Determinations Work Stages (part 2)

- Work in Progress
 - The FAA has verified the submitted case data and released it for study within the FAA.
- Determined
 - The determination is completed and available in PDF format on the web.
- Circularized
 - The case has been placed on public notice for 30 days to allow for public comment.

Terminated

The case has been terminated. The applicant will be notified by email.





Types of Determinations

• DNE

- Does Not Exceed
- EBO
 - Exceeds, But O.K.
- DNH
 - Determination of No Hazard
- DOH
 - Determination of Hazard
 - NPH

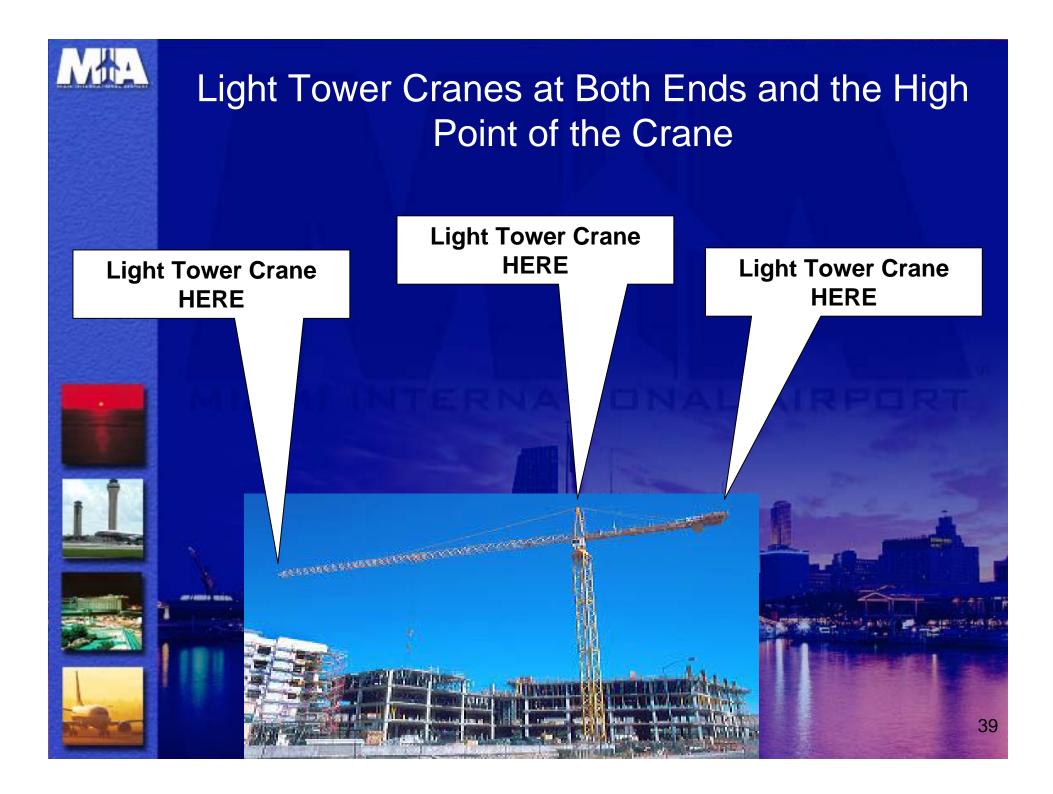


- Notice of Presumed Hazard
 - This is not a final determination. FAA requires further coordination with the applicant.

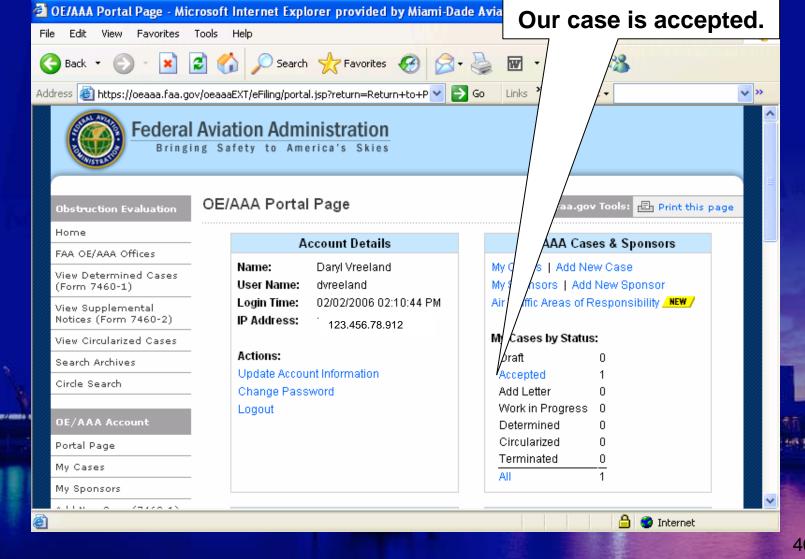


- ALL cranes must have a steady-burning red obstruction light according to AC 70/7460-1k or most recent update. This can be found at <u>https://oeaaa.faa.gov</u>.
- Light Tower cranes in 3 places.





This page allows you to view the status of your case as it goes through the study process.



40

It MAY be necessary to do the following PRIOR to raising the crane

- Air traffic will request a NOTAM at least 5 days in advance of this crane being erected.
- As a condition to this determination you must complete the following prior to crane being erected.
- Call and speak with Earl Newalu @ 404-305-5592 (do not leave a message) or
- E-mail me at <u>Earl.Newalu@faa.gov</u>. If you e-mail please request a return receipt to your e-mail. Only when you receive notification that your e-mail has been received does the 5 day notification timeframe begin.
- This must be completed at least 5 days prior to crane being erected.
- This will notify FAA facilities that a NOTAM is forthcoming.
- A NOTAM must be in place prior to this crane being erected.



When the crane work is complete, you MAY need to do the following:

- As a condition to this determination you must complete the following when the crane is finished, lowered and removed from the site.
- Call Earl Newalu @ 404-305-5592 and leave a message. or
- E-mail me at Earl.Newalu@faa.gov
- This will allow FAA facilities to resume normal operations.



Other possible conditions contractor/crane operator MAY have to perform:

- **Lower at Night**
- As a condition to this determination, the temporary structure should be lowered to the ground when not in use.
- **Notify Airport Manager**
- It is required that the manager of Miami International at 305-876-7077 be notified at least 3 business days prior to the temporary structure being erected and again when the structure is removed from the site.

Notify ATCT Manager

It is required that the manager of Miami International ATCT at 305-869-5411 be notified at least 2 hours prior to the temporary structure being erected and again when the structure is removed from the site.





Survey Accuracy Codes

Accuracy Codes for Aeronautical Studies

If a survey is required for us to precisely locate a structure, a registered Surveyor must provide the location in Latitude and Longitude in accordance with the North American Datum of 1983 (NAD 83). The survey must include the exact coordinates (in Degrees, Minutes, Seconds and Hundredths of a second), along with the elevation of the highest terrain at the base of the structure, stated in feet Above Mean Sea Level (AMSL).

HORIZONTAL Accuracy Codes:

Code Tolerance

1	20 Feet / 6 Meters
2	50 Feet / 15 Meters
. 3	100 Feet / 30 Meters
4	250 Feet / 75 Meters
VERT	ICAL Accuracy Codes:
<u>Code</u>	Tolerance
Α	3 Feet / 1 Meter
в	10 Feet / 3 Meters
С	20 Feet / 6 Meters

D 50 Feet /15 Meters

Example on Back



Example: If a "2C accuracy" survey is required, the surveyor must provide the location coordinates to an accuracy of 50 Feet (or 15 Meters) Horizontally and site Elevation to an accuracy of 20 Feet (or 6 Meters) Vertically.

If your surveyor needs a format to follow, they may use something similar to the following:

Re: (Company Site Name and or Site ID),

Located (in/near) City Name State

I certify that the above site is at latitude ______(N) and longitude ______(W) and that the site elevation is ______ feet AMSL. These coordinates are accurate to within ± ______ feet horizontally; and the elevation is accurate to within ± ______ feet vertically. The horizontal datum (coordinates) are in terms of the North American Datum of 1983 (NAD 83) and are expressed as degrees, minutes and seconds, to the nearest hundredth of a second. The vertical datum (heights) are in terms of the National Geodetic Vertical Datum of 1929 and are determined to the nearest foot.

(Signature and date)

(((The Surveyor's Seal must be affixed and readable, for this to be a valid Survey)))
Professional Surveyor No.

If you have any questions, call your Specialist or Technician.

Specialist - Earl P. Newalu Jr. @ 404-305-5592

Thank You

Questions and Answers

 Any further questions concerning any structure (temporary, permanent, cranes, natural, or manmade) in Miami-Dade County please call: Jose A. Ramos, Chief of Aviation Planning at 305-876-8080.